Implications of Earthquakes on the Stability of Tailings Dams

Tobias Rudolph, Wilhelm G. Coldewey

Institute for Geology-Palaeontology, University of Münster, Corrensstr. 24, 48149 Münster, Germany, tobias.rudolph@uni-muenster.de, coldewey@uni-muenster.de, http://www.angeo.uni-muenster.de

Abstract

Analyses of earthquakes show the need of detailed assessment of the vulnerability different industry sectors. As part of this assessment implication of earthquakes for the mining industry and especially the stability of the tailings ponds was investigated. Based on the serious dam failures a decision tree was developed to categorize the loss scenarios. To test the decision tree and to understand the impact of a tailings dam failure a 3D model for a hypothetical scenario was built for East Germany. The model clearly showed the local and regional impact on the environment.

Key words: Earthquakes, Tailings, Insurances, Dam Stability, Loss scenario, Germany, Decision tree

Introduction

Assessments for insurance losses from earthquake catastrophes showed in recent decades the need for a more detailed assessment of vulnerability to earthquakes. General analyses of earthquakes often consider only the vulnerabilities of industries and not the surface installations of mines and so special attention must be given especially to tailings ponds and tailings dams, for example. This is because in a loss-scenario the damage caused by a collapse of a tailings dam can be very serious and include wide ecological and economic losses. Prominent examples are the collapse of tailings dams in Aznalcollar, Spain and Baia Mare, Romania and the resulting contamination with tailings water and sludge. Therefore, it is necessary to understand precisely the earthquake exposure of such tailings facilities.

Date	Location	Magnitude	Description	Reference
10. Jan. 1928	Chile	8.3 (?)	 Flood wave of 2,800,000 m³ tailing material 500 m wide gap in the 61 m high dam 54 fatalities 	ICOLD 2001
- 20	TI O I	7.1	- Cause: Liquefaction	T
28. Mar. 1965	El Cobre, Chile	$m_{\rm L} = 7.1$	 Collapse of two dams of El Cobre copper mine Two flood waves of 350,000 m³ (new dam) and of 1,900,000 m³ (old dam) Downstream flow of 12 km The town of El Cobre was destroyed 	Idriss 2003 NEIC 2008
			- More than 200 fatalities	
19. Mar. 1971	Chungar Peru	$m_{\rm L} = 4.8$	 Landslide causes the break of a tailing dam Tailing mud destroyed the surface facilities of the mine and flew into the shafts Only 25 miners survived 	SZ 22. Mar. 1971 NEIC 2007
17. Jan. 1994	North- ridge, USA	$m_{\rm L} = 6.7$	 Collapse of the 24 m high dam of the Tapo Canyon Tailing 60 m wide breach Downstream flow of extended hundred meters in a canyon Considerable losses for the owner and a downstream water treatment facility 	Harder & Stewart 1996 NEIC 2008
Apr. 1995	Philip- pines	<i>m</i> _b = 6.2	 Collapse of a dam of the Surigao del Norte gold mine Several earthquakes damaged the internal dam structure Crest of the dam was a road Soaking of internal structure of the dam with infiltrating liquids (water) Collapse of the dam with a time lag 	BRGM 2000 NEIC 2008

 Table 1 Summary of important loss scenarios of tailing failures caused by earthquakes.

Methods

A research programme was carried out to collect data on global loss-scenarios where tectonic earthquakes triggered the collapse of a tailings dam (Tab. 1).

The results showed that it was possible to categorise and classify the reasons for and the consequences of collapses of tailings dams. The main surface-loss scenarios are fractures and breaches, liquefaction, slumping and spilling. The subsurface operations could also be affected by flooding of the mine or the destruction of facilities needed for the subsurface operations. Overall these research results, together with the dependency between the design of the tailings dam and the loss-scenarios, are used firstly to develop a decision-tree to assess vulnerability, as well as ecological and economic consequences of collapses (Fig. 1).

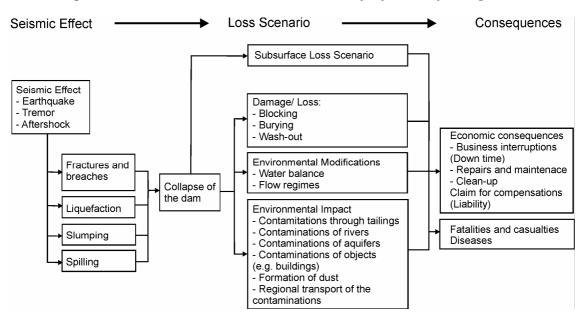
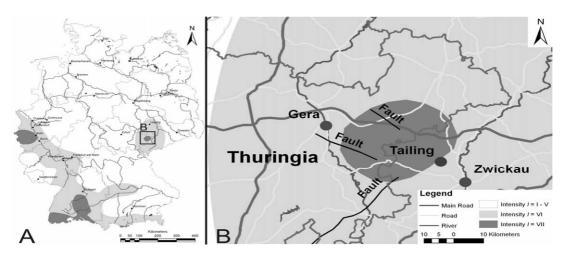


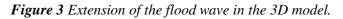
Figure 1 Decision tree to assess the loss scenarios for failures of tailing dams.

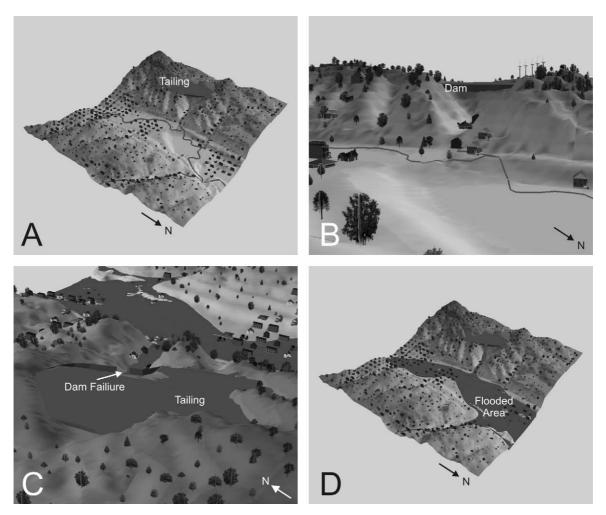
Furthermore, this knowledge was used to assess the exposure of tailings dams from mines in former East Germany. The earthquake activity in that region was utilised to model a hypothetical case of a tailings dam collapse (Fig. 2). A special exposure exists of mapable fault systems in that area which could be activated (Fig. 2B).

The resulting 3-D model clearly showed the impact of such loss-scenarios and highlighted possible problems of the migrating water and mud wave in a densely populated area (Fig. 3A – Fig. 3D).

Figure 2 Earthquake intensities for Germany (A) and for the area of the hypothetical case of the dam collapse (B) (Munich Re 2000, BGR 2004).







Conclusions

In summary, the exposure of German tailings facilities to earthquakes is low, especially because of the effective standards and regulations which are used to operate them. However, a collapse of a tailings dam could lead to a wide range of loss-scenarios. Overall, the main earthquake-triggered collapses of dams are breaches and liquefactions. These loss-scenarios could lead to severe local and regional environmental damage and contamination, also leading to high economic losses with high costs for down time and compensation.

References

BRGM (2000): Management of mining, quarrying and ore-processing waste in the European Union. Orleans, 83 pp.

BGR (2004) Geologische Karte GK20000 Deutschland Maßstab 1:2,000,000

Harder, JF, Stewart, JP (1996) Failure of Tapo Canyon Tailings Dam. J. Perf. Constr. Fac. 10(3): 109-114

ICOLD (2001) Tailings Dams, Risk of dangerous occurrences, Bulletin 121. Paris, 45 pp.

Idriss IM (2003) Some Considerations in the Assessment of the Performance of Tailings Dams during Earthquakes - Int Workshop on Seismic Stability of Tailings Dams Case Western Reserve University Cleveland, Ohio, 2003 http://ecivwww.cwru.edu/civil/xxz16/Tailings%20Dam/Idriss.pdf, Last Access February 8, 2008 Münchener Rück (2000) Welt der Naturgefahren, CD-Rom; München.

NEIC 2008: National Earthquake Information Center - http://neic.usgs.gov/neis/epic/epic_global.html, Last Access February 8, 2008

SZ (Süddeutsche Zeitung) March 22, 1971: Hunderte Tote in den Anden.